## US 1 Safety Evaluation

#### **CHRIS EATOUGH**

BICYCLE AND PEDESTRIAN COORDINATOR HOWARD COUNTY OFFICE OF TRANSPORTATION

SEPTEMBER 18, 2018



### Status

## US 1 Safety Evaluation Draft Final Report Posted at: <a href="https://www.howardcountymd.gov/US1Safety">www.howardcountymd.gov/US1Safety</a>

#### **Public Meetings:**

Thursday September 27, 7pm Savage Fire Station Community Room, 8521 Corridor Road, Savage MD 20763

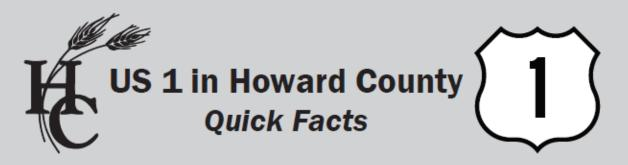
Thursday October 11, 7pm Elkridge Branch Library Hockley Room, 6540 Washington Boulevard, Elkridge MD

# Why?

#### Pedestrian and Bicycle Crash Severity

Severity	2011	2012	2013	2014	2015	2016	Total
No Injury	8	8	9	4	6	12	47
Possible Injury	22	25	23	10	9	25	114
Injury	40	41	39	31	44	38	233
Severe Injury	14	2	18	16	8	16	74
Fatal	0	1	2	2	3	9	17
Total	84	77	91	63	70	100	485

8 of these 12 were in the US 1 corridor



**Corridor Length:** 10.9 Miles from Elkridge to North Laurel **Sidewalks:** 6.4 Miles of Sidewalk

- 0.9 miles of roadway with sidewalk on both sides
- ► 4.6 miles of roadway with sidewalk on one side
- ► 6.0 miles of roadway with no sidewalks

Crosswalks: 8 Marked Crosswalks across US 1

Bus Stops: 31 RTA, 14 MTA, 2 shared RTA/MTA

- ▶ 11 RTA stops and 10 MTA stops have no sidewalk access
- ▶ 24 RTA stops, 8 MTA stops, and both shared stops are more than 500 feet from a crosswalk across US 1

Bike Lanes: 0.4 miles

Posted Speed Limits: 35 MPH to 50 MPH

**Busiest Segment for Motor Vehicles:** 


Whiskey Bottom Road to MD 32 (41,200 veh/day)

**Least Busy Segment for Motor Vehicles:** 

Old Washington Road to the Patapsco River (23,840 veh/day)

2016 Crash History: 257 total crashes

- ► 161 Property Damage Crashes
- ▶ 92 Injury Crashes (3 pedestrian crashes, 1 bike crash)
- ► 4 Fatal Crashes (4 pedestrian crashes with 5 fatalities)







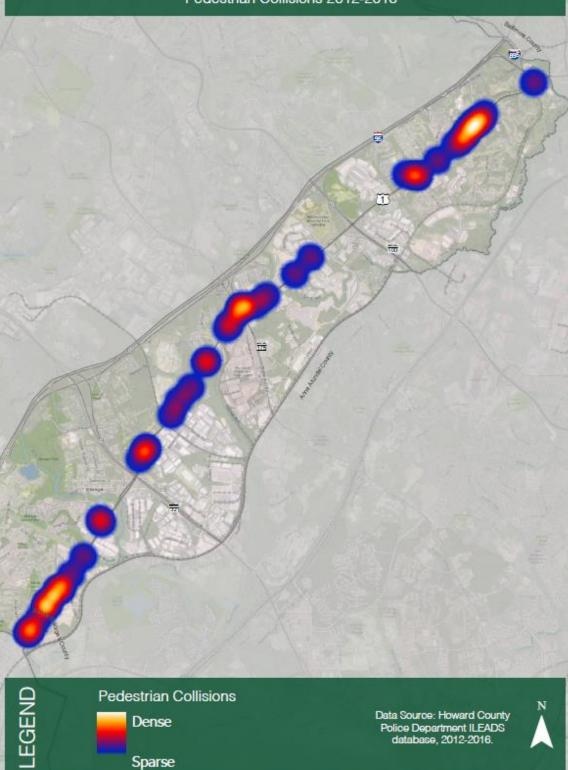




## US 1 Safety Evaluation on Bicyclist and Pedestrian Safety



Pedestrian Collisions 2012-2016



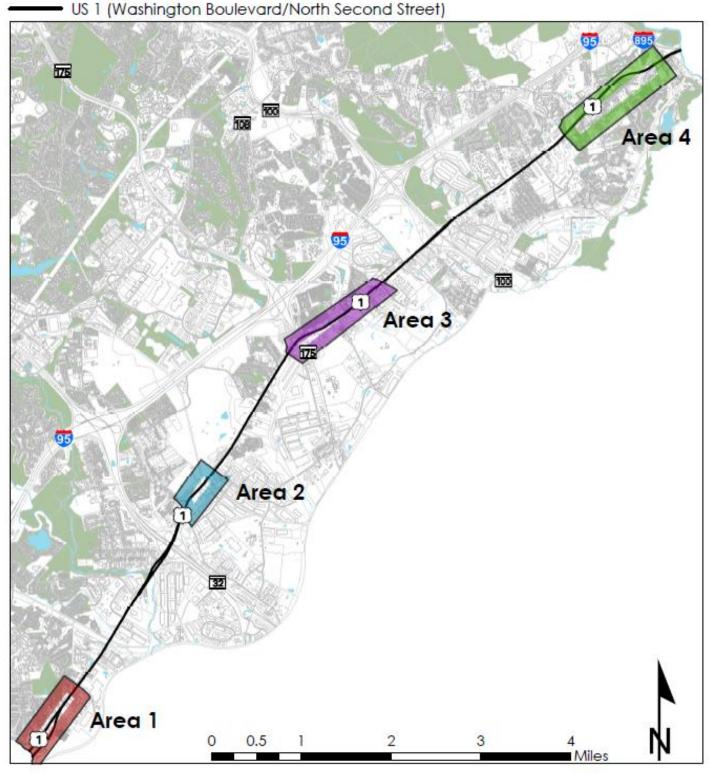
#### US 1 Safety Evaluation Focus Areas



Focus Area 2: Guilford Rd to Patuxent Range Rd

Focus Area 3: Crestmount Rd/Assateague Dr to Cemetery Ln

Focus Area 4: Greenfield Rd to Levering Ave



### Resources

# US 1 Safety Evaluation <a href="https://www.howardcountymd.gov/US1Safety">www.howardcountymd.gov/US1Safety</a>

#### **Chris Eatough**

Bicycle and Pedestrian Coordinator Howard County Office of Transportation <a href="mailto:ceatough@howardcountymd.gov">ceatough@howardcountymd.gov</a>